

Taxonomy & Inventories

Biodiversity of extant snails (Gastropoda, Mollusca) in the Pliocene Mountain Spur Natural Reserve (Northern Apennine, Italy)

Federico Plazzi[‡], Guido Pedroni^{§,}I

‡ University of Bologna, Department of Biological, Geological and Environmental Sciences, Bologna, Italy § Ente di Gestione per i Parchi e la Biodiversità - Emilia Orientale - Sede Parco Reg.le Corno alle Scale, Bologna, Italy | World Biodiversity Association, Verona, Italy

Corresponding author: Federico Plazzi (federico.plazzi@unibo.it)

Academic editor: Yasen Mutafchiev

Received: 26 Sep 2022 | Accepted: 15 Mar 2023 | Published: 21 Mar 2023

Citation: Plazzi F, Pedroni G (2023) Biodiversity of extant snails (Gastropoda, Mollusca) in the Pliocene Mountain Spur Natural Reserve (Northern Apennine, Italy). Biodiversity Data Journal 11: e95688.

https://doi.org/10.3897/BDJ.11.e95688

Abstract

Background

To date, there is a substantial lack of information about gastropods from the Tuscan-Emilian Apennine in the north of Italy, notwithstanding the availability of detailed and comprehensive literature on this molluscan class. We present a gastropod fauna from the Natural Reserve of the Pliocene Mountain Spur: to our knowledge, this is the first investigation of the extant gastropod fauna in the Tuscan-Emilian Apennine and one of the few in the Apennine's mountain chain as a whole.

New information

We describe a gastropod fauna comprised by 25 species, belonging to 18 genera and 10 families: the general figure which is emerging is an assemblage of European and Mediterranean-European species, with a single Asian contribution. Several shells were collected as embedded in sandy-clayey soils and showed fossilisation traces: therefore, we

[©] Plazzi F, Pedroni G. This is an open access article distributed under the terms of the Creative Commons Attribution License (CC BY 4.0), which permits unrestricted use, distribution, and reproduction in any medium, provided the original author and source are credited.

regard these shells as subfossil samples. Namely, subfossil shells are from the species *Pomatias elegans, Granaria frumentum, Retinella olivetorum, Xerolenta obvia obvia, Oxychilus* cf. *draparnaudi, Monacha cartusiana* and *Monacha cantiana*. The present checklist is the first report in the Tuscan-Emilian Apennine and Emilia-Romagna areas for six taxa: *Morlina glabra glabra, Oxychilius alliarius, Xerosecta cespitum, Fruticicola fruticum, Xerogyra spadae* and *Xerolenta obvia* obvia.

Keywords

Pliocene Mountain Spur, Tuscan-Emilian Apennine, checklist, molluscan fauna, Gastropoda, Eupulmonata, pulmonate molluscs, subfossils

Introduction

The order Stylommatophora is by far the best-known and largest order of the superorder Eupulmonata (Gastropoda), including approximately 25,000-30,000 terrestrial species in 104 families (Mordan and Wade 2008, Brusca et al. 2016, Doğan et al. 2020, Kosicka et al. 2022). Stylommatophorans are comprised of land snails and slugs. The shell may be completely or partly enveloped by dorsal mantle or may be absent. The crown age of stylommatophorans has been estimated around the Late Cretaceous, about 140 million years ago (Doğan et al. 2020).

Currently, 2,087 species of non-marine gastropods are known to inhabit Europe. Amongst these non-marine gastropod species, as many as 1,834 (87.88%) are eupulmonates, of which only 24 (1.31%) are non-stylommatophorans; in Italy, 345 species belonging to Eupulmonata have been detected (Welter-Schultes 2012). However, it is worth recalling that groups such as Hydrobioidea and related taxa are comprised of very small freshwater snails with really restricted ranges and diffused nomenclatural issues and only expert taxonomists are able to identify such groups that are, therefore, largely underestimated (or absent) in faunal checklists (Welter-Schultes 2012).

The area of the Pliocene Mountain Spur is a system of rocky outcrops of sandstone dating back to the Pliocene, which ranges between 2.58 and 5.33 million years ago (mya). The Pliocene Mountain Spur encompasses the valleys of rivers Setta, Savena, Zena and Idice; it spans over the Tuscan-Emilian Apennines for a length of about 15 km, covering an approximate surface area of 2,628 ha (Fig. 1).

The Natural Reserve of the Pliocene Mountain Spur was created in 2006. It covers a narrower area (around 757 ha), consisting of a small-sized, 8 km-long mountain chain between Sasso Marconi and Brento, from the beginning of the Setta Valley. It is included in the Sites of Community Importance and in the Special Protection Areas (SCI/SPA IT4050012), as well as in the Natura 2000 Network (2628 ha); moreover, it is safeguarded under the Emilia-Romagna Regional Landscape Territorial Plan and the established Faunal Oasis.




Figure 1. doi

A map of the Pliocene Mountain Spur Area. The Natural Reserve is highlighted in green; sampling localities are shown with numbers 1-10 and refer to those in Table 1 and shown in Fig. 2. Lower left insert shows a typical morphology of the Spur: the sandstone wall of Rocca di Badolo with its large ledge.

Table 1.

Detected species and relative sampling localities. Sampling sites are shown in Fig. 2. Whenever subfossils shells were found beside living specimens, this is shown in the "Subfossils" column; otherwise, only living specimens were collected.

| (Sub)Species | Sampling locality | Elevation (m a.s.l.) | Date | Coordinates | Number of samples | Depth (cm) | Subfossils | Habitat |
|---------------------|----------------------------|-------------------------|------------------|-------------------------|-------------------------|---------------|------------|---|
| Pomatias elegans | Fosso Raibano (3) | 231 | 12.IX. 2020 | 44.3711°N, 11.2742°E | > 15 | 0-60 | Yes | Sandy-clayey underbrush |
| Pomatias elegans | Monte Mario (1) | 231 | 31.VIII. 2020 | 44.3716°N 11.2729°E | > 10 | 0 | No | Grass beside the road |
| Pomatias elegans | Monte Mario (slope) (2) | 241 | 17.VIII. 2021 | 44.3718°N, 11.2730°E | 3 | 0 | No | Sandy underbrush below sandstone cliff |

| (Sub)Species | Sampling | Elevation (m a.s.l.) | Date | Coordinates | Number of samples | Depth (cm) | Subfossils | Habitat |
|-----------------------------------|---|-------------------------|------------------|-------------------------|-------------------------|---------------|------------|--------------------------------------|
| Pomatias elegans | Road to Monte Adone (below Campiuno) (6) | 374 | 30.VIII. 2020 | 44.3479°N, 11.2839°E | > 15 | 0-60 | Yes | Grassy slopes along the road |
| Pomatias elegans | Campiuno (7) | 421 | 30.VIII. 2020 | 44.3449°N, 11.2888°E | 6 | 0 | No | Underbrush slopes with reddish soil |
| Pomatias elegans | Road between Monte del Frate and Monte Adone (5) | 336 | 28.VIII. 2020 | 44.3482°N, 11.2832°E | 8 | 0 | No | Conglomerate outcrops along the road |
| Pomatias elegans | Monte del Frate (basement) (4) | 335 | 6.IX. 2021 | 44.3511°N, 11.2862°E | > 15 | 0 | No | Very high outcrops above the road |
| Granaria frumentum apennina | Campiuno (7) | 421 | 31.XII. 2018 | 44.3449°N, 11.2888°E | 1 | 0 | No | Underbrush slopes with reddish soil |
| Granaria frumentum illyrica | Road between Monte del Frate and Monte Adone (5) | 336 | 28.VIII. 2020 | 44.3482°N, 11.2832°E | 2 | 0 | No | Conglomerate outcrops along the road |
| Granaria frumentum illyrica | Campiuno (7) | 421 | 31.XII. 2020 | 44.3449°N, 11.2888°E | 1 | 0-40 | Yes | Underbrush slopes with reddish soil |
| Granaria variabilis | Campiuno (7) | 421 | 31.XII. 2018 | 44.3449°N, 11.2888°E | 2 | 0 | No | Underbrush slopes with reddish soil |

| (Sub)Species | Sampling locality | Elevation (m a.s.l.) | Date | Coordinates | Number of samples | Depth (cm) | Subfossils | Habitat |
|--------------------------------------|---|-------------------------|------------------|-------------------------|-------------------------|---------------|------------|---|
| Jaminia quadridens quadridens | Road between Monte del Frate and Monte Adone (5) | 336 | 28.VIII. 2020 | 44.3482°N, 11.2832°E | 3 | 0 | No | Conglomerate outcrops along the road |
| Jaminia quadridens quadridens | Campiuno (7) | 421 | 31.XII. 2018 | 44.3449°N, 11.2888°E | 2 | 0 | No | Underbrush slopes with reddish soil |
| Euomphalia strigella strigella | Monte Adone (top) (9) | 654 | 13.XII. 2021 | 44.3409°N, 11.2952°E | 1 | 0 | No | Sandy plain with sparse shrubs |
| Monaca cantiana | Campiuno (7) | 421 | 31.XII. 2018 | 44.3449°N, 11.2888°E | 2 | 0-60 | Yes | Underbrush slopes with reddish soil |
| Monaca cantiana | Road to Monte Adone (below Campiuno) (6) | 374 | 28.VIII. 2020 | 44.3479°N, 11.2839°E | 9, > 15 juv. | 0 | No | Vegetation beside the road towards Brento |
| Monacha cartusiana | Lower road to Monte del Frate, curve (4) | 335 | 28.VIII. 2020 | 44.3511°N, 11.2862°E | 2 | 0-50 | Yes | At the base of high sandstone walls |
| Monacha martensiana | Campiuno (7) | 421 | 5.IX. 2021 | 44.3449°N, 11.2888°E | 2 | 0 | No | Underbrush slopes with reddish soil |
| Monachoides incarnatus | Campiuno (7) | 421 | 5.IX. 2021 | 44.3449°N, 11.2888°E | 4 | 0 | No | Underbrush slopes with reddish soil |
| Cornu aspersum | Monte Mario (slope) (2) | 241 | 31.VIII. 2020 | 44.3718°N, 11.2730°E | 1 | 0 | No | Sandy underbrush below sandstone cliff |
| Helix cincta | Monte Mario (1) | 231 | 31.VIII. 2020 | 44.3716°N, 11.2729°E | > 15 | 0 | No | Grass beside the road |

| (Sub)Species | Sampling locality | Elevation (m a.s.l.) | Date | Coordinates | Number of samples | Depth (cm) | Subfossils | Habitat |
|---|--|-------------------------|------------------|-------------------------|-------------------------|---------------|------------|---|
| Helix cincta | Brento (8) | 436 | 28.VII. 2020 | 44.3373°N, 11.2963°E | 3 | 0 | No | Sandstone outcrops |
| Helix ligata | Monte Mario (slope) (2) | 241 | 31.VIII. 2020 | 44.3718°N, 11.2730°E | 2 | 0 | No | Sandy underbrush below sandstone cliff |
| Morlina glabra glabra | Monte Mario (slope) (2) | 241 | 31.VIII. 2020 | 44.3718°N, 11.2730°E | 1 | 0 | No | Sandy underbrush below sandstone cliff |
| Oxychilus alliarius | Monte Mario (slope) (2) | 241 | 31.VIII. 2020 | 44.3718°N, 11.2730°E | 1 | 0 | No | Sandy underbrush below sandstone cliff |
| Oxychilus cf. draparnaudi | Brento (8) | 436 | 28.VIII. 2020 | 44.3373°N, 11.2963°E | 2 | 0-50 | Yes | Sandstone outcrops |
| Retinella olivetorum olivetorum | Fosso Raibano (3) | 231 | 12.IX. 2020 | 44,3711°N, 11,2742°E | 4 | 0-50 | Yes | Sandy-clayey underbrush |
| Retinella olivetorum olivetorum | Road to Monte Adone (below Campiuno) (6) | 241 | 28.VIII. 2020 | 44.3479°N, 11.2839°E | 1 | 0 | No | Vegetation beside the road towards Brento |
| Candidula unifasciata unifasciata | Monte Mario (slope) (2) | 241 | 17.VIII. 2021 | 44.3718°N, 11.2730°E | 2 | 0 | No | Sandy underbrush below sandstone cliff |
| Cernuella neglecta | Road to Monte Adone (below Campiuno) (6) | 241 | 28.VIII. 2020 | 44.3479°N, 11.2839°E | 2 | 0 | No | Vegetation beside the road towards Brento |
| Cernuella cf. virgata | Fosso Raibano (3) | 231 | 12.IX. 2020 | 44.3711°N, 11.2742°E | 1 | 0 | No | Sandy-clayey underbrush |

| (Sub)Species | Sampling locality | Elevation (m a.s.l.) | Date | Coordinates | Number of samples | Depth (cm) | Subfossils | Habitat |
|-------------------------------------|---|-------------------------|------------------|-------------------------|-------------------------|---------------|------------|---|
| Xerogira spadae | Monte Mario (slope) (2) | 241 | 17.VIII. 2021 | 44.3718°N, 11.2730°E | 1 | 0 | No | Sandy underbrush below sandstone cliff |
| Xerolenta obvia obvia | Brento, towards Pianoro (10) | 428 | 5.IX. 2021 | 44.3426°N, 11.3065°E | 2 | 0 | No | Grassy sandstone outcrops |
| Xerolenta obvia obvia | Monte Mario (slope) (2) | 241 | 31.VIII. 2020 | 44.3718°N, 11.2730°E | 1 | 0-40 | Yes | Sandy underbrush below sandstone cliff |
| Xerosecta cespitum | Road between Monte del Frate and Monte Adone (5) | 336 | 12.VI. 2022 | 44.3482°N, 11.2832°E | 2 | 0 | No | Conglomerate outcrops along the road |
| Helicodonta obvoluta obvoluta | Lower road to Monte del Frate, curve (4) | 335 | 5.IX. 2021 | 44.3511°N, 11.2862°E | 1 | 0 | No | At the base of high sandstone walls |
| Fruticicola fruticum | Fosso Raibano (3) | 231 | 12.IX. 2020 | 44.3711°N, 11.2742°E | 1 | 0 | No | Sandy-clayey underbrush |
| Fruticicola fruticum | Brento, towards Pianoro (10) | 428 | 5.IX. 2021 | 44.3426°N, 11.3065°E | 3 | 0 | No | Grassy sandstone outcrops |

The molluscan fauna that we present herein is of relevant interest, since the Northern Apennine has seldom been an object of well-structured malacological studies. Data are lacking for the Natural Reserve presented above; comprehensive publications on molluscan fauna of the Northern Apennines (or of smaller areas within) are limited, the most detailed and in-depth study being a work on the area surrounding Pistoia (Cianfanelli 2009), to which a few other works should be added (Bodon and Cianfanelli 2002, Bodon 2007). Conversely, Northern Apennine areas might turn out to be actually very interesting because of the peculiar morphological and ecological features of the region, including the mountain ridge above the tree line (approximately 2,000 m); lacustrine basins and surrounding habitats; gullies and caverns that may be found in Apennine hills. Indeed, the study of this fauna provided insightful information on gastropod ecology and biogeography.

Materials and methods

The present work contributes to the current knowledge of extant gastropod molluscs of the Pliocene Mountain Spur, with special reference to the superorder Eupulmonata. Furthermore, we also report subfossil samples, i.e. molluscan (in the present case) samples that did not complete the long and complicated physical/chemical fossilisation process (see, for instance, Gambetta (1934), Cuscani Politi (1988), Lencioni (2006)).

The faunal list and ecology notes are partly taken from previous work (Kerney and Cameron 1979, Boato et al. 1984, Boato et al. 1987, Cossignani and Cossignani 1995, Welter-Schultes 2012, Cossignani and Cossignani 2020).

Mollusc specimen collection was carried out by exploring several Reserve sites, sampling both from the surface and removing the sandy-clayey sediment derived from erosion, down to a depth of 50-80 cm. Living specimens were collected for all the species of the molluscan fauna presented here; subfossil specimens were also collected for some of them (Table 1). Specimens were collected from different sources: leaf litter, rocky outcrop crevices, lower side of rock fragments, sandy deposit along the paths and at the base of sandstone walls and soil in the proximity of water bodies. Sampling sites are detailed and shown in Table 1 and Fig. 2.




Figure 2. doi

Study area. **a** overview of the Pliocene Mountain Spur; **b** sampling site 1 (Monte Mario); **c** sampling site 2 (slopes of Monte Mario); **d** sampling site 3 (Fosso Raibano); **e** sampling site 4 (base of Monte del Frate); **f** sampling site 5 (road between Monte del Frate and Monte Adone); **g** sampling site 6 (road to Monte Adone, below Campiuno); **h** sampling site 7 (Campiuno); **i** sampling site 8 (Brento); **j** sampling site 9 (top of Monte Adone); **k** sampling site 10 (Brento, towards Pianoro).

Species determination was carried out on conchological characters, relying on the available malacological literature (e.g., Kerney and Cameron 1979, Cossignani and Cossignani 1995, Cianfanelli 2009, Welter-Schultes 2012, Cossignani and Cossignani 2020).

Shells were deposited and stored in the collection of one of the authors (GP). Each specimen was given a specimen ID; the abbreviation "PMS" stands for "Pliocene Mountain Spur" and each site is followed by the reference number as provided in Table 1.

Checklist of gastropod molluscs (Littorinimorpha and Eupulmonata) in the Pliocene Mountain Spur Natural Reserve (Northern Apennines, Italy)

Class Gastropoda Cuvier, 1795

Subclass Caenogastropoda L. R. Cox, 1960

Order Littorinimorpha Golikov & Starobogatov, 1975

Superfamily Littorinoidea Children, 1834

Family Pomatiidae Newton, 1891 (1828)

Pomatias elegans (O. F. Müller, 1774)

Materials

- a. country: Italy; locality: Fosso (Rio) Raibano (3), PMS, Setta Valley; verbatimElevation:
 331 m; eventDate: 12.IX.2020; individualCount: several specimens; recordedBy: Pedroni; identifiedBy: Pedroni; occurrenceID: CE507DD9-F489-53F7-9B21-83C963A6A4C9
- country: Italy; locality: Monte Mario (1), PMS, Setta Valley; verbatimElevation: 231 m; eventDate: 31.VIII.2020; individualCount: several specimens; recordedBy: Pedroni; identifiedBy: Pedroni; occurrenceID: A4C6A5BC-1688-5E46-97DB-C326924CF0C0
- c. country: Italy; locality: Monte Mario slopes (2), PMS, Setta valley; verbatimElevation: 241 m; eventDate: 17.VIII.2021; individualCount: 3; recordedBy: Pedroni; identifiedBy: Pedroni; occurrenceID: EF7C25FA-BA6A-59F7-A04D-EE9C2C9B2701
- d. country: Italy; locality: Road to Monte Adone (below Campiuno) (6), PMS, Setta Valley; verbatimElevation: 374 m; eventDate: 30.VIII.2020; individualCount: several specimens; recordedBy: Pedroni; identifiedBy: Della Bella & Scarponi; occurrenceID: 39C40D1D-FCFB-58A7-9E72-B327D7F07050
- country: Italy; locality: Road to Monte Adone (below Campiuno) (6), PMS, Setta Valley; verbatimElevation: 374 m; eventDate: 28.VIII.2020; individualCount: 8 + several juveniles;

- recordedBy: Pedroni; identifiedBy: Della Bella & Scarponi; occurrenceID: 8CC927F5-EC56-575F-B9E4-85542DAB8F6C
- f. country: Italy; locality: Near Campiuno, between Monte del Frate and Monte Adone (reddish soil outcrop) (7), PMS, Setta Valley; verbatimElevation: 421 m; eventDate: 30.VIII.2020; individualCount: 6; recordedBy: Pedroni; identifiedBy: Della Bella & Scarponi; occurrenceID: AB47EEA8-8A12-584B-A831-1C7F29575591
- g. country: Italy; locality: Near Campiuno, between Monte del Frate and Monte Adone (7), PMS; verbatimElevation: 421 m; eventDate: 5.IX.2021; individualCount: 4; recordedBy: Pedroni; identifiedBy: Pedroni; occurrenceID: 62D95ECA-5CF8-5EB3-9D6F-810F63F4ED2C

Notes: Shell thick, ovoidal and grossly conical; spire with 4-5 convex coils; pattern reticulated, ranging from beige to light purple; operculum calcareous or chalky. Some specimens were collected on sandy-clayey slopes that line the road connecting Monte del Frate and Monte Adone, down to a depth of 60 cm. Others were collected at similar depths in the underbrush along a creek (Fosso Raibano); finally, some specimens were collected from the underbrush floor. The species is thermophilic and euryecious; it is widespread and present on calcareous soils, in meadows and underbrush, either uncultivated or cultivated, from hills to plains (Cossignani and Cossignani 1995). Drought periods of several months do not affect survival of this species (Welter-Schultes 2012). Recalling it is a burrowing species, it requires a loose substrate (Kerney and Cameron 1979), where it can dig at least 10 cm, to estivate or hibernate (Welter-Schultes 2012). This species has been described as xerophilic and calcicolous (Boato et al. 1984); moreover, it has been found in the Quaternary dune at Capo Mele (Savona, Italy) as a fossil (Boato et al. 1984).

Subclass Heterobranchia Burmeister, 1837

Superorder Eupulmonata Haszprunar & Huber, 1990

Order Stylommatophora A. Schmidt, 1855

Suborder Helicina Rafinesque, 1815

Superfamily Chondrinoidea Steenberg, 1925

Family Chondrinidae Steenberg, 1925

Granaria frumentum subsp. apennina (Küster, 1847)

Material

 a. country: Italy; locality: Road to Monte Adone (below Campiuno) (6), PMS, Setta Valley; verbatimElevation: 374 m; eventDate: 31.XII.2018; individualCount: 1; recordedBy: Pedroni; identifiedBy: Pedroni; occurrenceID: EA9A84CB-A72E-558B-9582-89E97979B3A1

Notes: Shell cylindrical, short, stubby, brownish; cervical callus thick; grooves thin and regular; normally the aperture shows eight folds and four palatal lamellae, visible from outside (Nardi and Niero 2013). A only single specimen was collected beside the road, at the surface, near Campiuno.

Granaria frumentum subsp. illyrica (Rossmässler, 1835)

Materials

- country: Italy; locality: Road to Monte Adone (below Campiuno) (6), PMS, Setta Valley; verbatimElevation: 374 m; eventDate: 28.VIII.2020; individualCount: 2; recordedBy: Pedroni; identifiedBy: Della Bella & Scarponi; occurrenceID: 1E28A32E-33C6-5EC1-AAFA-8E71CC9E57A6
- country: Italy; locality: Near Campiuno, between Monte del Frate and Monte Adone (7), PMS, Setta Valley; verbatimElevation: 421 m; eventDate: 31.XII.2020; individualCount: 1; recordedBy: Pedroni; identifiedBy: Della Bella & Scarponi; occurrenceID: 0671FEB1-7A7A-5816-90F4-ECE0142B4252
- c. country: Italy; locality: Near Campiuno, between Monte del Frate and Monte Adone (7), PMS, Setta Valley; verbatimElevation: 421 m; eventDate: 5.IX.2021; individualCount: 1; recordedBy: Pedroni; identifiedBy: Pedroni; occurrenceID: 39CBB887-B673-50CB-AFEE-A81DD289725C

Notes: Shell cylindrical, short, stubby, brownish. Only one specimen out of four was collected at a depth of about 40 cm, near Campiuno on reddish soil. The subspecies is typically found on calcareous soils in the underbrush litter, as well as at the base of rocks, in sunny calcareous areas, on screes and walls (Cossignani and Cossignani 1995, Kerney and Cameron 1979, Welter-Schultes 2012, Nardi and Niero 2013). The subspecies can be found up to 1,300 m a.s.l. in Switzerland (Welter-Schultes 2012).

Granaria variabilis (Draparnaud, 1801)

Material

country: Italy; locality: Road to Monte Adone (below Campiuno) (6), PMS, Setta Valley; verbatimElevation: 374 m; eventDate: 31.XII.2018; individualCount: 2; recordedBy: Pedroni; identifiedBy: Della Bella & Scarponi; occurrenceID: CBC717D2-4AD1-5585-BF5A-0B5F0FFE9AD8

Notes: Shell cylindrical, short, stubby, brownish. Specimens were collected on the sandy underbrush soil, at the surface. The species inhabits environments with calcareous soils, provided that herbaceous or shrubby vegetation is present (Cossignani and Cossignani 1995, Nardi and Niero 2013). *Granaria variabilis* is a xerothermophilic species that dwells also on dry walls, from the sea level to 1,600 m a.s.l. (Kerney and Cameron 1979, Boato et al. 1984, Welter-Schultes 2012).

Superfamily Pupilloidea W. Turton, 1831

Family Enidae B. B. Woodward, 1903 (1880)

Jaminia quadridens subsp. quadridens (O. F. Müller, 1774)

Materials

- country: Italy; locality: Road to Monte Adone (below Campiuno) (6), PMS, Setta Valley; verbatimElevation: 374 m; eventDate: 28.VIII.2020; individualCount: 3; recordedBy: Pedroni; identifiedBy: Della Bella & Scarponi; occurrenceID: BEE2EDF3-FBAE-509A-988E-65D64E33B693
- country: Italy; locality: Road between Monte del Frate and Monte Adone (5), PMS, Setta Valley; verbatimElevation: 336 m; eventDate: 31.XII.2018; individualCount: 2; recordedBy: Pedroni; identifiedBy: Della Bella & Scarponi; occurrenceID: A9D5E691-3782-5561-A659-62F62F047987
- c. country: Italy; locality: Near Campiuno, between Monte del Frate and Monte Adone (7), PMS, Setta Valley; verbatimElevation: 421 m; eventDate: 5.IX.2021; individualCount: 1; recordedBy: Pedroni; identifiedBy: Pedroni; occurrenceID: DE4469CE-CD68-55C6-AEAD-44C7ACB4B8EB

Notes: Shell small, grossly stubby and cylindrical; spire with 7-9 coils; four teeth are visible in the aperture, at different levels of development; peristome white; colour beige. Samples were collected on sandy soils beside the road to Monte Adone, at the surface, as well as in underbrush upstream to the road, near Campiuno. This subspecies inhabits calcareous soils and lives on grass and shrubs in sunny areas, as well as under rocks, in crevices and on screes (Cossignani and Cossignani 1995). Calcareous soils are populated by this subspecies from the plain to the mountain levels, in xeric environments, less commonly on grassy and shrubby vegetation (Kerney and Cameron 1979). It tolerates extensive grazing and can be found in sheep and goat pastures, up to 2,400 m a.s.l. in the Alps (Welter-Schultes 2012). It was also reported as a Pleistocene fossil from Varazze (Savona, Italy; Boato et al. (1984)).

Superfamily Helicoidea Rafinesque, 1815

Family Hygromiidae Tryon, 1866

Euomphalia strigella subsp. strigella (Draparnaud, 1801)

Material

a. country: Italy; locality: Monte Adone (top) (9), PMS; verbatimElevation: 654 m; eventDate:
 13.XII.2021; individualCount: 1; recordedBy: Pedroni; identifiedBy: Pedroni;
 occurrenceID: C6EBFEE0-B361-5441-B9D3-6CFF0076345B

Notes: Shell solid, globular, ranging from brown to reddish-brown; border of the aperture white; the last part of the last coil leans towards the aperture. Adult specimens of this subspecies inhabit moderately open and sunny habitats, avoiding excessive moisture, as is the case for the top of Monte Adone. It is possible, even if uncommon, to find individuals of this subspecies in deciduous woods, either in the leaf litter or on trunks or in hedgerows and scrub (Kerney and Cameron 1979, Cossignani and Cossignani 1995, Girod 2011). It lives in shrubs, between leaves and semi-dry meadows at sunny slopes, up to 1,600 m a.s.l. (Welter-Schultes 2012).

Monacha cantiana (Montagu, 1803)

Materials

- a. country: Italy; locality: Road between Monte del Frate and Monte Adone (5), PMS, Setta
 Valley; verbatimElevation: 336 m; eventDate: 31.XII.2018; individualCount: 2; recordedBy:
 Pedroni; identifiedBy: Della Bella & Scarponi; occurrenceID: 5CEE747A-6604-5E17 A809-4BABAB38D985
- country: Italy; locality: Road to Monte Adone (below Campiuno) (6), PMS, Setta Valley; verbatimElevation: 374 m; eventDate: 28.VIII.2020; individualCount: 9 + several juveniles; recordedBy: Pedroni; identifiedBy: Della Bella & Scarponi; occurrenceID: FE561B99-CB3C-5930-9EC7-638BBA0880AC

Notes: Shell globular and thin, with a maximum of six coils; globally whitish and translucent, but the last coil is reddish around the peristome; umbilicus evident, but not completely open. Some specimens were collected down to a depth of 60 cm, below Campiuno. The species inhabits open environments, typically near water bodies and at lower elevations (Boato et al. 1984, Cossignani and Cossignani 1995, Cossignani and Cossignani 2020). It is not found in woods, rather it lives in roadside verges, hedges (Kerney and Cameron 1979), railways, dunes and well-drained calcareous soils (Welter-Schultes 2012).

Monacha cartusiana (O. F. Müller, 1774)

Material

 country: Italy; locality: Monte del Frate (at the base of the mountain in a moist dell) (4), PMS, Setta Valley; verbatimElevation: 335 m; eventDate: 28.VIII.2020; individualCount: 2; recordedBy: Pedroni; identifiedBy: Della Bella & Scarponi; occurrenceID: 513F70C9-75C0-54D6-9324-53E95FC05D31

Notes: Shell delicate, whitish, sometimes beige; peristome edge shows a thin, brown-reddish band; more flattened than *M. cantiana*. Specimens were collected near to the high sandstone outcrops of Monte del Frate, at a depth of approximately 50 cm. This is a thermophilic species with a wide distribution, inhabiting meadows, cultivated fields, gardens, vineyards, roadsides and ruins (Cossignani and Cossignani 1995, Girod 2011, Welter-Schultes 2012); it also tolerates sheep or cattle grazing in grasslands (Welter-Schultes 2012). It is common to find this species even at hill elevations, albeit it

becomes rare above 700 m (Kerney and Cameron 1979, Boato et al. 1984, Welter-Schultes 2012).

Monacha martensiana (Tiberi, 1869)

Material

 a. country: Italy; locality: Near Campiuno, between Monte del Frate and Monte Adone (7), PMS, Setta Valley; verbatimElevation: 421 m; eventDate: 5.IX.2021; individualCount: 1 + 1 juvenile; recordedBy: Pedroni; identifiedBy: Pedroni; occurrenceID: E714C6A5-E7D5-5D89-B9C8-65CC8D744B16

Notes: Shell ranging from whitish to cream, translucent, similar to other species of the genus *Monacha*, but the shell is more flattened. The species dwells in habitats with grassy vegetation, such as meadows, on calcareous substrates (Cossignani and Cossignani 1995, Welter-Schultes 2012).

Monachoides incarnatus (O. F. Müller, 1774)

Material

 a. country: Italy; locality: Near Campiuno, between Monte del Frate and Monte Adone (7), PMS; verbatimElevation: 421 m; eventDate: 5.IX.2021; individualCount: 4; recordedBy: Pedroni; identifiedBy: Pedroni; occurrenceID: 7E444BCE-95AC-5687-BA9D-33DF51218C30

Notes: Shell ranging from yellowish to brown-reddish, translucent; microsculpture reticulated, regular, very fine; aperture edge is normally reddish, with a whitish band inside; umbilicus very narrow, but open. This thermophilic subspecies (Girod 2011) can be found in moist environments, woods and hedges, in sunny areas, up to an elevation of 1,500 m a.s.l., especially when shrubby vegetation is present (Kerney and Cameron 1979, Cossignani and Cossignani 1995, Girod 2011). Juveniles climb up plants and feed on rotting vegetation, while adults feed on dead leaves of plants near water bodies (Welter-Schultes 2012).

Family Helicidae Rafinesque, 1815

Cornu aspersum (O. F. Müller, 1774)

Material

a. country: Italy; locality: Slopes of Monte Mario (2), PMS, Setta Valley; verbatimElevation:
 231 m; eventDate: 31.VIII.2020; individualCount: 1; recordedBy: Pedroni; identifiedBy:
 Torchi & Pedroni; occurrenceID: 387D7323-CCBB-5FC8-8E7F-96F767117F06

Notes: Background colour from yellowish to beige to greenish; normally 1-5 spiral brown bands are present, well evident, with yellow or white grooves; peristome white, the edge being more or less folded outside; umbilicus closed in adults. The single

specimen was collected in the underbrush, at the surface, below the walls of Monte Mario. This species inhabits natural meadows, shrubs, dunes, cultivated fields, as well as gardens (Cossignani and Cossignani 1995, Welter-Schultes 2012). It is often a garden pest and has been artificially dispersed across Europe (Kerney and Cameron 1979, Welter-Schultes 2012).

Helix cincta O. F. Müller, 1774

Materials

- a. country: Italy; locality: Monte Mario (1), PMS, Setta Valley; verbatimElevation: 231 m; eventDate: 31.VIII.2020; individualCount: several specimens; recordedBy: Pedroni; identifiedBy: Pedroni; occurrenceID: 2EF8E4CE-FFA0-5A46-9895-A5FFF4248C7F
- country: Italy; locality: Near Brento (8), PMS, Setta Valley; verbatimElevation: 436 m;
 eventDate: 28.VIII.2020; individualCount: 3; recordedBy: Pedroni; identifiedBy: Della
 Bella & Scarponi; occurrenceID: 8F341085-DAEA-5669-9C49-C56931C66206

Notes: Colour globally brown; shape globular; suture shallow; whorls thick and rounded; umbilicus open. Specimens were collected beside the road to Monte Adone-Brento, at the surface. This species inhabits grassy habitats, rocky areas and woodlands (Cossignani and Cossignani 1995). It can burrow in the soil and remain burrowed for long periods: in Crete, it appears for only a few days in a year at the first winter rainfall (Welter-Schultes 2012).

Helix ligata O. F. Müller, 1774

Material

a. country: Italy; locality: Slopes of Monte Mario (2), PMS, Setta Valley; verbatimElevation:
 241 m; eventDate: 31.VIII.2020; individualCount: 2; recordedBy: Pedroni; identifiedBy:
 Pedroni; occurrenceID: 119F39EC-11D6-54FC-AB64-D7C1D7F458D6

Notes: The shell is highly variable; typically, it is large, ranging from beige to brown in colour. Specimens were caught in a sandy underbrush, at the surface. This species is common in dense vegetation along water bodies, as well as in the underbrush, in mountain areas from Northern Apennine to Calabria, sometimes over the timberline (Cossignani and Cossignani 1995, Welter-Schultes 2012).

Family Geomitridae C. R. Boettger, 1909

Candidula unifasciata subsp. unifasciata (Poiret, 1801)

Material

a. country: Italy; locality: Slopes of Monte Mario (2), PMS, Setta Valley; verbatimElevation:
 241 m; eventDate: 17.VIII.2021; individualCount: 2; recordedBy: Pedroni; identifiedBy:
 Pedroni: occurrenceID: DA8D1352-57EA-54A3-BABE-446817C4E7C5

Notes: Shell medium-sized to small; ranging from white to grey, with a dark brown band and other patterns (bands or spots) on the lower region; 5-6 coils are present; peristome thick, sometimes with teeth; umbilicus narrow. Specimens were collected in the underbrush, close to the sandstone walls of Monte Mario, at the surface. Individuals of this subspecies perfer dry environments between rocks and rocky outcrops, dry meadows and walls (Cossignani and Cossignani 1995, Welter-Schultes 2012, Cossignani and Cossignani 2020) or, more generically, open habitats and areas where grasses were somewhat scraped, from the mountain plain to the vegetation limit in high altitude plain, up to 2,400 m (Kerney and Cameron 1979, Welter-Schultes 2012). This subspecies is also known as a Pleistocene fossil in the Verezzi area (Savona, Italy; Boato et al. (1984)).

Cernuella neglecta (Draparnaud, 1805)

Materials

- a. country: Italy; locality: Road to Monte Adone (near Campiuno) (6), PMS, Setta Valley; verbatimElevation: 374 m; eventDate: 28.VIII.2020; individualCount: 2; recordedBy: Pedroni; identifiedBy: Della Bella & Scarponi; occurrenceID: 2A416867-0A6A-5CA9-ABE8-00E2D7658DC5
- country: Italy; locality: Near Brento, (10), PMS, Savena Valley; verbatimElevation: 428 m; eventDate: 5.IX.2021; individualCount: 4; recordedBy: Pedroni; identifiedBy: Pedroni; occurrenceID: 008BAE09-14E1-5152-9398-3455C6FCADE9

Notes: Shell small, with white and brown stripes; shape somewhat flattened; umbilicus well open. Specimens were collected on sandy-clayey slopes in front of the road between Monte del Frate and Monte Adone, at the surface. Normally, this species lives in roadsides and screes, on coastal dunes, as well as in arid grasslands (Kerney and Cameron 1979, Cossignani and Cossignani 1995, Cossignani and Cossignani 2020). *Cernuella neglecta* climbs herbal plants and trunks to estivate (Welter-Schultes 2012). The range characterisation of this species is hampered by misidentification in literature (Welter-Schultes 2012).

Cernuella virgata (Da Costa, 1778)

Material

a. country: Italy; locality: Fosso Raibano, Raibano Valley (3), PMS, Setta Valley; verbatimElevation: 331 m; eventDate: 12.IX.2020; individualCount: 1; recordedBy: Pedroni; identifiedBy: Pedroni; identificationQualifier: cf. virgata; occurrenceID: 3003A40D-0E5C-50E9-87AE-6EEB0E3252FF

Notes: Shell with 5-7 coils, variable in colour and shape, with or without bands; umbilicus open; peristome brown in adults. The specimen was collected along the path in the underbrush through the small Raibano Valley, at the surface. The species inhabits dry, open places: arid meadows, ruderal habitats, hedgerows and grassland (Kerney and Cameron 1979). *Cernuella virgata* also lives on dunes (Kerney and

Cameron 1979): in Romagna, specimens were collected on sandy dunes in the Rimini (Italy) area (Cossignani and Cossignani 1995). This species can live at roadsides, in harvested fields and railways; it ascends vertical walls and attaches to tall plants to escape bottom heat (Welter-Schultes 2012). In Italy, this taxon is highly polymorphic, both in terms of shell structure and genital morphology, so that doubt was cast whether it is a single species or a species complex (Boato et al. 1984).

Xerogyra spadae (Calcara, 1845)

Material

country: Italy; locality: Slopes of Monte Mario (2), PMS, Setta Valley; verbatimElevation:
 241 m; eventDate: 17.VIII.2021; individualCount: 1; recordedBy: Pedroni; identifiedBy:
 Pedroni; occurrenceID: 05D69269-1C3E-5C29-96A6-5182F7611BF9

Notes: The specimen was collected in the underbrush below the walls of Monte Mario, at the surface. This species typically inhabits cool, moist underbrushes, in rocky grasslands, even at high elevation on the Apennine Mountains (Cossignani and Cossignani 1995, Welter-Schultes 2012). This is the first report for the Northern Apennine and Emilia-Romagna areas.

Xerolenta obvia subsp. obvia (Menke, 1828)

Materials

- country: Italy; locality: Monte Mario (1), PMS, Setta Valley; verbatimElevation: 231 m; eventDate: 31.VIII.2020; individualCount: 5; recordedBy: Pedroni; identifiedBy: Pedroni; occurrenceID: FDDD1A48-4DA9-57AB-8219-DE4B3F193DDD
- country: Italy; locality: Near Brento, (10), PMS, Savena Valley; verbatimElevation: 428 m; eventDate: 5.IX.2021; individualCount: 2; recordedBy: Pedroni; identifiedBy: Pedroni; occurrenceID: C232715D-7DF3-5EAB-A4B1-29665DE088EF

Notes: Shell thick, smooth, medium-sized and flattened; 5-6 coils in adults; background colour white or white-yellowish, with variable bands, ranging from dark brown to black. Some specimens were collected below the walls of Monte Mario at a depth of about 40 cm. The subspecies is typical of xerothermophilic habitats, such as arid meadows (Cossignani and Cossignani 1995), but also dunes, vineyards, ruins, roadsides and railway dams (Welter-Schultes 2012). It is more active in winter than in summer, when it is active only at rainfalls (Welter-Schultes 2012). It attains up to 2,000 m in the Alps (Kerney and Cameron 1979); this is the first report for the Northern Apennine and Emilia-Romagna areas.

Xerosecta cespitum (Draparnaud, 1801)

Material

country: Italy; locality: Road between Monte del Frate and Monte Adone (5), PMS, Setta
 Valley; verbatimElevation: 336 m; eventDate: 12.VI.2022; individualCount: 2; recordedBy:

Pedroni; identifiedBy: Pedroni; occurrenceID: A584CEB2-3F7E-585C-AA1D-449296410568

Notes: Shell medium-sized, very variable, ranging from grey to yellow, with variable bands and spots; 5-6 flattened coils are present; peristome whitish or reddish; umbilicus large. The species inhabits meadows, ruderal habitats, roadsides and margins of arable fields (Cossignani and Cossignani 1995, Welter-Schultes 2012, Cossignani and Cossignani 2020). It is common near coasts and in valleys, but it can inhabit sunny mountain slopes in rocky areas in Italy (Welter-Schultes 2012). This is the first report for the Tuscan-Emilian Apennine and Emilia-Romagna areas.

Family Helicodontidae Kobelt, 1904

Helicodonta obvoluta subsp. obvoluta (O. F. Müller, 1774)

Material

 country: Italy; locality: Monte del Frate (4), PMS, Setta Valley; verbatimElevation: 335 m; eventDate: 5.IX.2021; individualCount: 1; recordedBy: Pedroni; identifiedBy: Pedroni; occurrenceID: E428237B-B8A9-5F14-ACAE-0B5723E39376

Notes: Shell medium-sized to small, hairy; umbilicus open; ranging from dark brown to brown; flattened above; peristome flattened; lips somewhat thick, white, with a callus in the aperture with three lobes. This subspecies is found in forests under fallen branches, leaf litter and between stones, usually on calcareous substrate; in the Alps, it may reach 1,900 m, but is rarely found above 1,500 m (Kerney and Cameron 1979, Giusti et al. 1985, Welter-Schultes 2012). It may weakly climb up tree trunks and hibernates in rotting wood logs (Welter-Schultes 2012). Hairs on the shell can reach 1 mm in length and are usually permanent (Welter-Schultes 2012).

The collection site of the present specimen is of particular interest, at the base of sandstone outcrops in a small, moist dell with abundant vegetation - a site which may represent a refugial micro-environment with respect to ecological features of this subspecies.

Family Camaenidae Pilsbry, 1895

Fruticicola fruticum (O. F. Müller, 1774)

Materials

a. country: Italy; locality: Fosso Raibano, Raibano Valley (3), PMS, Setta Valley; verbatimElevation: 231 m; eventDate: 12.IX.2020; individualCount: 1; recordedBy: Pedroni; identifiedBy: Pedroni; occurrenceID: 95568C74-02E6-5D98-9204-64145558F19D

 country: Italy; locality: Near Brento (10), PMS, Savena Valley; verbatimElevation: 428 m; eventDate: 5.IX.2021; individualCount: 3; recordedBy: Pedroni; identifiedBy: Pedroni; occurrenceID: 0CFDFB44-BDD2-5981-923C-7EDA1DF0FF9F

Notes: Shell medium-sized, globular; umbilicus deep; ranging from white to brown in colour. The specimen was collected in the underbrush, at the surface. The species inhabits open meadows, as well as wood leaf litter, edges of woods and bushes in moist habitats (Cossignani and Cossignani 1995), while it is normally absent from open, sunny sites, since it is sensitive to drought (Kerney and Cameron 1979, Welter-Schultes 2012). This species was also found in the Padan Plain (Boato et al. 1984). It feeds on dead leaves, herbs and mushrooms (Welter-Schultes 2012). This is the first report for the Tuscan-Emilian Apennine and Emilia-Romagna areas.

Superfamily Gastrodontoidea Tryon, 1866

Family Oxychilidae Hesse, 1927 (1879)

Morlina glabra subsp. glabra (Rossmässler, 1835)

Material

a. country: Italy; locality: Slopes of Monte Mario (2) PMS, Setta Valley; verbatimElevation:
 241 m; eventDate: 31.VIII.2020; individualCount: 1; recordedBy: Pedroni; identifiedBy:
 Pedroni; occurrenceID: 129A9E1F-8AB6-540C-AAFD-C30C48F3D477

Notes: Shell with five coils; diameter of about 14 mm; deep sutures. The single specimen of *M. g. glabra* was collected in a sandy underbrush below the walls of Monte Mario. Normally, this subspecies is found in underbrush, rocks and screes on open hillsides, as well as in biotopes in front of caves and in open, moist environments, but also leaf litter of deciduous and coniferous forests (Kerney and Cameron 1979, Cossignani and Cossignani 1995, Welter-Schultes 2012). It is mailny montane and can reach up to 1,850 m a.s.l. in Switzerland (Kerney and Cameron 1979). It feeds on plants and juvenile snails (Welter-Schultes 2012). This is the first report for the Northern Apennine and Emilia-Romagna areas.

Oxychilus alliarius (J. S. Miller, 1822)

Material

a. country: 241 m; locality: Slopes of Monte Mario (2), PMS, Setta Valley; verbatimElevation:
 241 m; eventDate: 31.VIII.2020; individualCount: 1; recordedBy: Pedroni; identifiedBy:
 Pedroni; occurrenceID: CE90D943-667C-5BB7-872B-6E30967CEECC

Notes: Shell small, yellow-brown, lucent, flattened, with very few, packed coils. The specimen was collected in the underbrush. This species inhabits the leaf litter in broad-leaved, deciduous forests, as well as woods, fields, rocks and gardens; rarely it also inhabits acidic places, such as conifer plantations (Kerney and Cameron 1979,

Cossignani and Cossignani 1995). It can also be found at water margins and in cultivated areas with moist meadows (Welter-Schultes 2012). This is the first report for the Tuscan-Emilian Apennine and Emilia-Romagna areas.

Oxychilus draparnaudi (H. Beck, 1837)

Material

a. country: Italy; locality: Near Brento (8), PMS, Setta Valley; verbatimElevation: 436 m; eventDate: 28.VIII.2020; individualCount: 2; recordedBy: Pedroni; identifiedBy: Della Bella & Scarponi; identificationQualifier: cf. draparnaudi; occurrenceID: E94F290E-6777-5EBE-A1C9-EDA1433C6C8F

Notes: The shell is similar to *O. alliarius*, but the colour is darker. Both specimens were collected in the wood upstream to the road to Monte Adone-Brento, at a depth of 40-50 cm. This species inhabits the leaf litter in broad-leaved, deciduous forests; caves, even in depth; vegetation and rocky outcrops with a suitable level of moisture and sheltering (Boato et al. 1984, Cossignani and Cossignani 1995). It is also common in gardens, urban waste ground, roadside rubbish, compost heaps and greenhouses (Kerney and Cameron 1979, Welter-Schultes 2012). *O. draparnaudi* feeds on earthworms, juvenile slugs, juvenile snails, even cat and dog food (Welter-Schultes 2012). Fossils from genus *Oxychilus* were found in Quaternary sites near to Pietra Ligure and Capo Mele (Savona, Italy; Boato et al. 1984).

Family Gastrodontidae Tryon, 1866

Retinella olivetorum subsp. olivetorum (Gmelin, 1791)

Materials

- a. country: Italy; locality: Fosso Raibano, Raibano Valley (3), PMS, Setta Valley; verbatimElevation: 231 m; eventDate: 12.IX.2020; individualCount: 4; recordedBy: Pedroni; identifiedBy: Pedroni; occurrenceID: B1B7282D-479F-55B9-A4EA-83D9614CDEAA
- country: Italy; locality: Road to Monte Adone (below Campiuno) (6), PMS, Setta Valley; verbatimElevation: 374 m; eventDate: 28.VIII.2020; individualCount: 1; recordedBy: Pedroni; identifiedBy: Della Bella & Scarponi; occurrenceID: 690FA42A-CD0B-55E2-8DD8-28760ED2569E

Notes: Shell yellowish-brown, dextral, medium-sized, thin, almost transparent, globular, with 5-6 coils; sutures well evident; umbilicus large, deep, funnel-shaped; peristome unfolded and thin. Some specimens were collected at a depth of up to 50 cm along the Raibano Valley path. Normally, *R. o. olivetorum* inhabits shady hill and mountain meadows in chestnut and olive woods (Cossignani and Cossignani 1995, Welter-Schultes 2012, Cossignani and Cossignani 2020). It can survive drought inside the soil and appears only during and after longer rainfalls (Welter-Schultes 2012).

Discussion

In this work, we report a gastropod fauna comprised of 25 species and subspecies, classified in 18 genera and 10 families (Fig. 3; taxonomy and systematics following WoRMS Editorial Board (2022)). Subfossils shells were found for seven species, i.e. *P. elegans, G. frumentum illyrica, R. olivetorum olivetorum, O. cf. draparnaudi, X. obvia obvia, M. cantiana* and *M. cartusiana* (Table 1), which were also found alive. Therefore, there is no evidence pointing to the reduction (neither extinction) of the populations of these species in the Natural Reserve. To our knowledge, this is the first complete report about this mollusc clade in the Tuscan-Emilian Apennine and one of the few in the whole Apennine's mountain chain (De Stefani 1883, Castagnolo and Pettinelli 1993): even the checklist of Italian freshwater gastropod molluscs (Bodon et al. 2005) does not report information from the Pliocene Mountain Spur Natural Reserve.

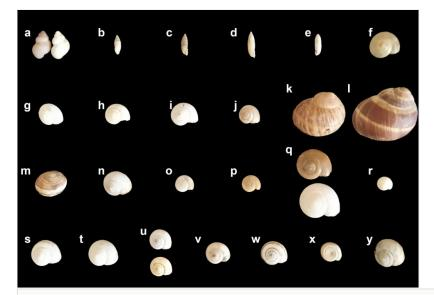


Figure 3. doi

Gastropod fauna of the Pliocene Mountain Spur Natural Reserve. a Pomatias elegans (Campiuno); b Granaria frumentum apennina (Campiuno); c Granaria furmentum illyrica (Monte Adone); d Granaria variabilis (Monte Adone); e Jaminia quadridens quadridens (road between Monte del Frate and Monte Adone); f Euomphalia strigella strigella (Monte Adone); g Monacha cantiana (Monte Adone); h Monacha cartusiana (Monte del Frate); i Monacha martensiana (Campiuno); j Monachoides incarnatus (Campiuno); k Cornu aspersum (Monte Mario); I Helix cincta (Monte Mario); m Helix ligata (Monte Mario); n Morlina glabra glabra (Monte Mario); o Oxychilus alliarius (Monte Mario); p Oxychilus cf. draparnaudi (Brento); q Retinella olivetorum olivetorum (Fosso Raibano); r Candidula unifasciata unifasciata (Monte Mario); s Cernuella neglecta (Brento); t Cernuella cf. virgata (Fosso Raibano); u Xerogyra spadae (Monte Mario); v Xerolenta obvoluta obvoluta (Monte Mario); y Fruticicola fruticum (Fosso Raibano).

Still, the present data should be taken as preliminary and further investigation is needed to completely characterise pulmonate molluscs in the Pliocene Mountain Spur Natural Reserve. Taxonomic work is still needed and consensus has not been reached on some of the present names: for example, *Cornu aspersum* (O. F. Müller, 1774) is listed as *Helix aspersa* Müller, 1774 by some authors (for instance, Welter-Schultes (2012)); *Morlina glabra glabra* (Rossmässler, 1835) is listed as *Oxychilus glaber glaber* (Rossmässler, 1835) by some authors (e.g. Kerney and Cameron (1979)). However, the general figure which is emerging from this site is an assemblage of European and Mediterranean-European elements, with a single Asian species, *Fruticicola fruticum* (Boato et al. 1984, Girod 2011). Furthermore, extensive field research should be carried out to further characterise the gastropod fauna of the Natural Reserve, with special reference to underrepresented groups, such as microgastropods or slugs.

Many species are associated with calcareous soils, which result from Pliocene sandstone geochemistry, that commonly present calcareous components (Scarponi 2002). These species are *P. elegans*, *Granaria frumentum illyrica*, *G. variabilis* and *Jaminia quadridens* quadridens; thus, these species should be taken as good indicators of calcareous soils.

Some taxa are xerothermophilic, meaning that they are associated with xeric areas, which are common in the Reserve because of the microclimate of some sites, such as the base of sandstones walls, which are, in some cases, 100 m high and more (Monte Mario, Rocca di Badolo, Monte Adone). These species are *Xerolenta obvia obvia*, *Euomphalia strigella strigella* and *Monachoides incarnatus incarnatus*, which are definitely xerothermophilic species and should be taken as guide species for these environments, but also *Granaria variabilis*, *Cernuella neglecta* and *Cernuella* cf. *virgata*. *Pomatias elegans* and *J. q. quadridens* are also associated with, but not exclusive of, xeric environments.

It is of particular interest the discovery of *Helicodonta obvoluta*, since it is associated with mountain cool, moist climates. It was collected in a small, moist dell below Monte del Frate along the road to Monte Adone, which, therefore, should be considered as a refugial zone because of its microclimatic conditions.

In broad-leaved, deciduous underbrush and along water bodies, as is the case for the small valley of Fosso Raibano (Fig. 2, site 3), there is a different microclimate, featuring cooler and moister traits. Indeed, some species are associated with that microclimate: *Helix ligata*, *Morlina glabra glabra*, *Oxychilus* cf. *draparnaudi* and *Xerogyra spadae*.

Several shells were collected at variables depths (20-60 cm) in sandy-clayey soils and show fossilisation traces, such as the loss of the original colour and the absorption or assimilation of that of the embedding sediment. Therefore, we consider these shells to be subfossil samples (Boato et al. 1984); they were determined as *P. elegans*, *G. f. illyrica*, *Retinella olivetorum olivetorum*, *Xerolenta obvia obvia*, *Oxichilius* cf. *draparnaudi*, *Monacha cartusiana* and *Monacha cantiana*.

It is well known (e.g. Raffi and Serpagli (1996)) that granulometry and deposition rate of the sediment significantly affect the fossilisation process that is undergoing within the sediment itself, which can be of many different types. In a nutshell, best preserved fossils are normally expected from fine-grained sediment rather than coarse ones. The organism initially poses on sediment surface and is then embedded, a process which can take place at various speeds. After burial, long chemical and physical processes drive these remains to become fossils; however, remains may be preserved even for long times, without undergoing such modifications - similar cases are known as subfossils (Brouwer 1972).

Immediately after death, organic matter decomposes; skeletal parts are disjointed, which, for Gastropods, means separating the shell from the operculum; then, maceration can take place in aquatic environments (Raffi and Serpagli 1996). These processes can occupy variable timespans and can lead to prefossilisation, resulting in subfossils. Shells become permineralised, increasing their thickness, or demineralised, reducing in thickness and robustness, because of dissolving substances. The latter phenomenon was observed, for example, in some bivalve fossil specimens from the "great ledge" of Rocca di Badolo. An example of a subfossil specimen of *Pomatias elegans* is shown *in situ* in Fig. 4.



Figure 4. doi
A subfossil specimen of *Pomatias elegans* (blue arrowhead) in situ (site 7, Campiuno).

The conservation status of subfossil specimens is compatible with the appearance of these species in the focal area in the upper Pliocene (end of the Piacenzian, which spans 3.6-2.58 million years ago) or in more recent times (Pleistocene, Holocene), pointing towards a stable presence up to extant populations.

Concluding, the present checklist is the first report in the Tuscan-Emilian Apennine and Emilia-Romagna areas for four taxa: *Morlina glabra glabra*, *Oxychilius alliarius*, *Xerosecta cespitum* and *Fruticicola fruticum*; moreover, two taxa are reported here for the first time from the entire Northern Apennine (and Emilia-Romagna as well): *Xerogyra spadae* and *Xerolenta obvia obvia*.

Acknowledgements

We are deeply indebted to Giano Della Bella, Daniele Scarponi and Chiara Torchi for their invaluable help and contribution to species determination. Thanks are also due to an anonymous reviewer, whose suggestions and criticism greatly improved the original manuscript.

Author contributions

GP conceived and supervised the study, collected the specimens and drafted the manuscript. FP wrote the original manuscript, analysed and updated the taxonomic information and finalised the checklist. Both authors revised, read and approved the final manuscript.

References

- Boato A, Bodon M, Giusti F (1984) Molluschi terrestri e d'acqua dolce delle Alpi Liguri.
 The Journal integrative Biogeography. Biogeographia 10: 237-371.
- Boato A, Bodon M, Giovannelli M, Mildner P (1987) Molluschi terrestri delle Alpi sudorientali. Biogeographia, Società Italiana di Biogeografia XIII: 429-528.
- Bodon M, Cianfanelli S (2002) Idrobiidi freatobi del bacino del Fiume Magra (Liguria-Toscana) (Gastropoda: Prosobranchia: Hydrobiidae). Bollettino Malacologico Italiano 38: 1-30.
- Bodon M, Cianfanelli S, Manganelli G, Pezzoli E, Giusti F (2005) Mollusca Gastropoda Prosobranchia ed Heterobranchia Heterostropha. Memorie del Museo Civico di Storia Naturale di Verona, 2 Serie, Sezione Scienze della Vita 16: 79-81.
- Bodon M (2007) Programma Interreg III C RFO "Robinwood", Studio sui Molluschi Terrestri del Parco dell'Aveto.
- Brouwer A (1972) Paleontologia generale. Le testimonianze fossili della vita. Edizioni scientifiche e tecniche Mondadori, Milano, 229 pp.
- Brusca R, Moore W, Shuster S (2016) Invertebrates. Third edition. Sinauer Associates, Inc., Publishers, Sunderland, Massachusetts U.S.A. [ISBN 978-1-60535-375-3]
- Castagnolo L, Pettinelli R (1993) Gli Sphaerioidea del Lago di Mezzano (Lazio settentrionale): segnalazione di una nuova stazione di *Pisidium henslowanum* (Sheppard, 1825) nell'Italia centrale. Bollettino Malacologico, Milano 29: 31-34.
- Cianfanelli S (2009) I Molluschi della Provincia di Pistoia: le specie da tutelare e quelle da combattere. Centro di Ricerca, Documentazione e Promozione del Padule di Fucecchio
- Cossignani T, Cossignani V (1995) Atlante delle conchiglie terrestri e dulciacquicole italiane. Ed. L'Informatore Piceno, Ancona, 208 pp.
- Cossignani T, Cossignani V (2020) Atlante delle conchiglie terrestri e dulciacquicole italiane. Nuova edizione. L'Informatore Piceno, Ancona, 228 pp.
- Cuscani Politi P (1988) Reperti fossili e subfossili del territorio senese. Accademia delle Scienze di Siena detta dei Fisiocratici, Siena, 76 pp.

- De Stefani C (1883) Molluschi viventi nelle Alpi Apuane, nel Monte Pisano e nell'Appennino adiacente. Bollettino della Società Malacologica Italiana 9: 53-107.
- Doğan Ö, Schrödl M, Chen Z (2020) The complete mitogenome of *Arion vulgaris* Moquin-Tandon, 1855 (Gastropoda: Stylommatophora): mitochondrial genome
 architecture, evolution and phylogenetic considerations within Stylommatophora. PeerJ
 8 https://doi.org/10.7717/peerj.8603
- Gambetta L (1934) Su alcuni molluschi continentali subfossili e viventi della Cirenaica e della Tripolitania orientale. Missione della Reale Accademia d'Italia a Cufra. XII. Reale Accademia d'Italia, Roma, 17 pp.
- Girod A (2011) Struttura ed evoluzione delle malacofaune terrestri in Italia settentrionale dal Tardoglaciale all'Olocene Iniziale. Preistoria Alpina 45: 159-171.
- Giusti F, Castagnolo L, Manganelli G (1985) La fauna malacologia delle faggete italiane: brevi cenni di ecologia, elenco delle specie e chiavi per il riconoscimento dei generi e delle entità più comuni. Bollettino Malacologico, Milano 21 (5-6): 69-144.
- Kerney MP, Cameron RAD (1979) A field guide to the land snails of Britain and northwest Europe. Collins, London, 288 pp.
- Kosicka E, Pieńkowska J, Lesicki A (2022) The complete mitochondrial genome of the terrestrial snail Monacha cartusiana (O.F. Müller, 1774) (Gastropoda, Eupulmonata, Hygromiidae). ZooKeys 1130: 65-78. https://doi.org/10.3897/zookeys.1130.91325
- Lencioni V (2006) I chironomidi subfossili (Diptera, Chironomidae) del Lago di Tovel (Trentino, Alpi centro-orientali): uno sguardo agli ultimi 400 anni. Studi Trentini di Scienze Naturali, Acta Biologica, Museo Tridentino di Scienze Naturali, Trento 81, suppl. 2: 155-165.
- Mordan P, Wade C (2008) Heterobranchia II: The Pulmonata. In: Ponder W (Ed.)
 Phylogeny and Evolution of the Mollusca. University of California Press, 17 pp. [ISBN 978-0-520-25092-5]. https://doi.org/10.1525/california/9780520250925.003.0015
- Nardi G, Niero I (2013) Una popolazione di Granaria frumentum frumentum (Draparnaud, 1801) (Pulmontata: Chondrinidae) in Trentino-Alto Adige. Lavori Società Veneta di Scienze Naturali 38: 37-48.
- Raffi S, Serpagli E (1996) Introduzione alla paleontologia. Rist. aggiornata. UTET, Torino, 654 pp.
- Scarponi D (2002) Analisi ecobiostratigrafica del Bacino Pliocenico Intrappenninico bolognese. Tesi di dottorato. Università di Bologna, Bologna, 115 pp.
- Welter-Schultes FW (2012) European non-marine molluscs, a guide for species identification/ Bestimmungsbuch für europäische Land- und Süsswassermollusken.
 First Edition. Planet Poster Editions, Göttingen, 586 pp.
- WoRMS Editorial Board (2022) World Register of Marine Species. https://www.marinespecies.org. Accessed on: 2022-9-21.