

Alma Mater Studiorum Università di Bologna  
Archivio istituzionale della ricerca

A Hardware-in-the-Loop Evaluation of the Impact of the V2X Channel on the Traffic-Safety Versus Efficiency Trade-offs

This is the final peer-reviewed author's accepted manuscript (postprint) of the following publication:

*Published Version:*

Bazzi A., Blazek T., Menarini M., Masini B.M., Zanella A., Mecklenbrauker C., et al. (2020). A Hardware-in-the-Loop Evaluation of the Impact of the V2X Channel on the Traffic-Safety Versus Efficiency Trade-offs. New York : Institute of Electrical and Electronics Engineers Inc. [10.23919/EuCAP48036.2020.9135714].

*Availability:*

This version is available at: <https://hdl.handle.net/11585/774345> since: 2020-10-13

*Published:*

DOI: <http://doi.org/10.23919/EuCAP48036.2020.9135714>

*Terms of use:*

Some rights reserved. The terms and conditions for the reuse of this version of the manuscript are specified in the publishing policy. For all terms of use and more information see the publisher's website.

This item was downloaded from IRIS Università di Bologna (<https://cris.unibo.it/>).  
When citing, please refer to the published version.

(Article begins on next page)

This is the final peer-reviewed accepted manuscript of:

A. Bazzi et al., "A Hardware-in-the-Loop Evaluation of the Impact of the V2X Channel on the Traffic-Safety Versus Efficiency Trade-offs," *2020 14th European Conference on Antennas and Propagation (EuCAP)*, Copenhagen, Denmark, 2020, pp. 1-5

The final published version is available online at:

<https://10.23919/EuCAP48036.2020.9135714>

© 2020 IEEE. Personal use of this material is permitted. Permission from IEEE must be obtained for all other uses, in any current or future media, including reprinting/republishing this material for advertising or promotional purposes, creating new collective works, for resale or redistribution to servers or lists, or reuse of any copyrighted component of this work in other works.

This item was downloaded from IRIS Università di Bologna (<https://cris.unibo.it/>)

**When citing, please refer to the published version.**

# A Hardware-in-the-Loop Evaluation of the Impact of the V2X Channel on the Traffic-Safety Versus Efficiency Trade-offs

Alessandro Bazzi\*, Thomas Blazek<sup>†</sup>, Michele Menarini<sup>‡</sup>, Barbara M. Masini<sup>‡</sup>

Alberto Zanella<sup>‡</sup>, Christoph Mecklenbräuer<sup>†</sup>, Golsa Ghiaasi<sup>§</sup>

\*University of Bologna, Italy, [alessandro.bazzi@unibo.it](mailto:alessandro.bazzi@unibo.it)

<sup>†</sup>TU Wien, Austria, [thomas.blazek@tuwien.ac.at](mailto:thomas.blazek@tuwien.ac.at), [cfm@nt.tuwien.ac.at](mailto:cfm@nt.tuwien.ac.at)

<sup>‡</sup>CNR-IEIT, Italy, [{michele.menarini,barbara.masini,alberto.zanella}@ieit.cnr.it](mailto:{michele.menarini,barbara.masini,alberto.zanella}@ieit.cnr.it)

<sup>§</sup>NTNU, Norway, [golsa.ghiaasi@ntnu.no](mailto:golsa.ghiaasi@ntnu.no)

**Abstract**—<sup>1</sup> Vehicles are increasingly becoming connected and short-range wireless communications promise to introduce a radical change in the drivers' behaviors. Among the main use cases, the intersection management is surely one of those that could mostly impact on both traffic safety and efficiency. In this work, we consider an intersection collision warning application and exploit an hardware-in-the-loop (HIL) platform to verify the impact on the risk of accidents as well as the average time to travel a given distance. Besides including real ITS-G5 compliant message exchanges, the platform also includes a channel emulator with real signals. Results show that the risk of collisions can be drastically reduced, with an overall trade-off between safety and traffic efficiency. At the same time, it is shown that the presence of real channel conditions cannot guarantee the same condition of zero-risk as with ideal channel propagation, remarking the importance of channel conditions and signal processing.

**Index Terms**—V2X; ITS-G5; channel emulation; hardware-in-the-loop simulation; intersection collision risk warning.

## I. INTRODUCTION

All future vehicles are expected to be equipped with wireless technologies enabling to share real time information and concurrently improve safety, optimize traffic, and provide novel services to the passengers. Probably, the process will ultimately lead to vehicles that will mostly be autonomous and connected to each other. A major step in this direction, which has long been promised, although it has not happened yet, is the full connectivity among vehicles through the use of short-range wireless communications. While various technologies are being considered and validated, including those around IEEE 802.11p and those in the area of cellular systems [1], still more investigations to quantify the impact of such systems on real large-scale scenarios are being carried out.

Among the various use cases where short-range communications are expected to play a crucial role, there is what ETSI calls intersection collision risk warning (ICRW) [2]. The prevention of accidents at intersections is in fact of utmost

importance towards vision zero, as demonstrated by several studies (for example, they accounted for more than 20% of crashes in Europe in [3] and for about 40% in the US in [4]).

This work focuses on the impact of an ICRW implementation, assuming vehicles connected using ITS-G5, which is the European technology based on IEEE 802.11p [5]. Particular emphasis will be given on the one hand on the trade-off between the granted safety level and the deriving traffic efficiency, and on the other hand on the impact of a realistic signal propagation.

To this aim, we have developed an hardware-in-the-loop (HIL) simulation platform that includes both ITS-G5 devices and a channel emulator. Differently from most of studies, which are based on simulators such as VEINS [6] or iTETRIS [7] and unavoidably approximate the physical layer, in this study the signal propagation and thus the effectiveness of communications is assessed through ITS-G5 transceivers and a channel emulator. Interestingly, the platform is implemented through a multi-laboratory approach, with a core part based on the traffic simulator SUMO [8] and the testing environment for vehicular applications running with devices in the loop (TRUDI) [9], running in Bologna, Italy, and the signal generation and channel emulation running in Vienna, Austria.

As a reference scenario we have considered an urban area of the city of Bologna, and the performance has been evaluated in terms of both the occurred collisions (network performance) and the average travel time (efficiency of the application). The results with the implemented ICRW application and the emulated channels are then compared with ideal reference conditions, remarking that the assumption of ideal channel conditions is not suitable to assess the real impact of vehicular applications.

## II. USE CASE DEFINITION

This study considers connected, human driven, vehicles in an urban area with moderate traffic. Each vehicle is equipped with an ICRW application helping the driver to be aware of approaching vehicles with the right of way. The aim is to focus on what would be possible today if all vehicles were equipped with the ITS-G5 technology and ICRW was implemented.

<sup>1</sup> 2020 IEEE. Personal use of this material is permitted. Permission from IEEE must be obtained for all other uses, in any current or future media, including reprinting/republishing this material for advertising or promotional purposes, creating new collective works, for resale or redistribution to servers or lists, or reuse of any copyrighted component of this work in other works. Accepted version, to be presented at EuCAP 2020.

**Algorithm 1** Intersection collision risk warning Algorithm

---

```

1: while Approaching an intersection without the right of
   way do
2:   def  $v$  : vehicle which runs ICW
3:   def  $n$  : vehicle closest to the intersection among those
   on the other roads
4:   def  $TT_x$ : time to reach the intersection of vehicle  $x$ 
5:   def  $\Delta T_w[s]$ : warning time threshold
6:   def  $\Delta T_A[s]$ : alarm time threshold
7:   def  $TB_x[s]$ : time to comfortably brake before the
   intersection
8:   def  $RT_x[s]$ : reaction time
9:
10:  Constantly calculate  $TT_v$  and  $TT_n$ 
11:  if  $|TT_v - TT_n| > \Delta T_w$  then
12:    IDLE
13:  else if  $|TT_v - TT_n| > \Delta T_A$  then
14:    WARNING
15:  else if  $|TT_v - TB_v - RT_v| > 0$  then
16:    WARNING
17:  else
18:    ALARM
19:  end if
20: end while

```

---

**A. Intersection collision warning application**

The implemented ICRW is summarized in Algorithm 1. It applies to those vehicles that are approaching an intersection and do not have the right of way. Specifically, the application calculates the level of risk, based on the real time information exchanged through the so-called cooperative awareness messages (CAMs), which are periodic messages transmitted via ITS-G5. If necessary, it warns the driver of a dangerous situation. Although here we assume cars driven by humans, the algorithm could be easily adapted to partially or fully automated vehicles.

The level of risk is evaluated by calculating the absolute difference between the time,  $TT_v$ , necessary to the vehicle to reach the intersection and the time,  $TT_n$ , necessary to the first of the vehicles approaching from the other roads to reach the same intersection and comparing it with some given thresholds.

More specifically, two thresholds denoted as *warning threshold*  $\Delta T_w > 0$  and *alarm threshold*  $\Delta T_A < \Delta T_w$  are assumed. The variable to be compared is obtained as  $\Delta TTT \triangleq |TT_v - TT_n|$ , where  $TT_x \triangleq d_x/v_x$ ,  $x$  stays for either  $v$  or  $n$ ,  $d_x$  is the distance between the vehicle and the intersection, and  $v_x$  is the speed of  $x$ .

If  $\Delta TTT$  is below  $\Delta T_w$  and above  $\Delta T_A$ , then the application sends a warning message to the driver. If  $\Delta TTT$  is below  $\Delta T_A$ , then it also sends a warning message if the time is sufficient for a safe and comfort break, otherwise it generates an alarm to request a sudden action by the driver.

A field trial example of an early version of the application, not including the risk levels, was presented in [9].

TABLE I  
LINK LEVEL CHANNEL MODELS [11]

Name	Tap	$\eta_i^2$ [dB]	$\tau_i$ [ns]	$f_{i,d}$ [Hz]	Profile
Urban LOS	$i = 1$	0	0	0	Static
	$i = 2$	-8	117	236	HalfBT
	$i = 3$	-10	183	-157	HalfBT
	$i = 4$	-15	333	492	HalfBT
Urban NLOS	$i = 1$	0	0	0	Static
	$i = 2$	-3	267	295	HalfBT
	$i = 3$	-4	400	-98	HalfBT
	$i = 4$	-10	533	591	HalfBT

**B. Channel models**

The channel models combine pathloss and small-scale fading. The pathloss is given by

$$PL(d) = L_0 + \beta 10 \log_{10} \left( \frac{d}{1m} \right) \quad (1)$$

with  $L_0 = 47.86$  dB and the pathloss exponent  $\beta = 2.5$ , similar to [10]. On top of this pathloss, we model small-scale fading according to a stationary tapped-delay line model

$$h(\tau, t) = \sum_{i=1}^N 10^{\frac{\eta_i^2}{10}} h_i(t) \delta(\tau - \tau_i). \quad (2)$$

Here,  $\eta^2$  is the relative path power in dB,  $\tau_i$  is the relative path delay of the  $i$ th tap, and  $h_i(t)$  is a stationary fading trace. We use the channel model parameters for urban line of sight (LOS) and non line of sight (NLOS) as shown Tab. I and defined in [11]. The models use  $N = 4$  taps, and assume the first tap to be completely static. The other taps are all Rayleigh distributed, and use half-bathtub spectra (HalfBT).  $f_D$  indicates the maximum Doppler spread, while the sign shows whether the left or right side is nonzero.

**C. Output metrics**

The following two output metrics are used, one dealing with safety and the other with traffic efficiency. For both of them, the reference situation is when all drivers are careful and respect the rights of way, in that case no collision occurs.

1) *Average collisions per hour*: It indicates the number of collisions between two vehicles that have occurred during the simulations, averaged over 1 hour. This metric highlights the effectiveness of the ICRW to improve safety at intersections.

2) *Time improvement to careful case*: Considering the time needed to travel a reference distance (e.g., 1 km), it is defined as the time difference between the time spent by the vehicle to travel the distance and the time that the vehicle would spend if all drivers were always careful and diligently respected the rights of way. This metric quantifies the improvement in traffic efficiency and a negative value means that more time is (on average) required to cover the same distance.

**III. THE HARDWARE-IN-THE-LOOP PLATFORM**

The HIL platform consists of two main parts, one based on the HIL platform TRUDI [9] and the traffic simulator SUMO [8], running in Bologna, and the other focusing on signal

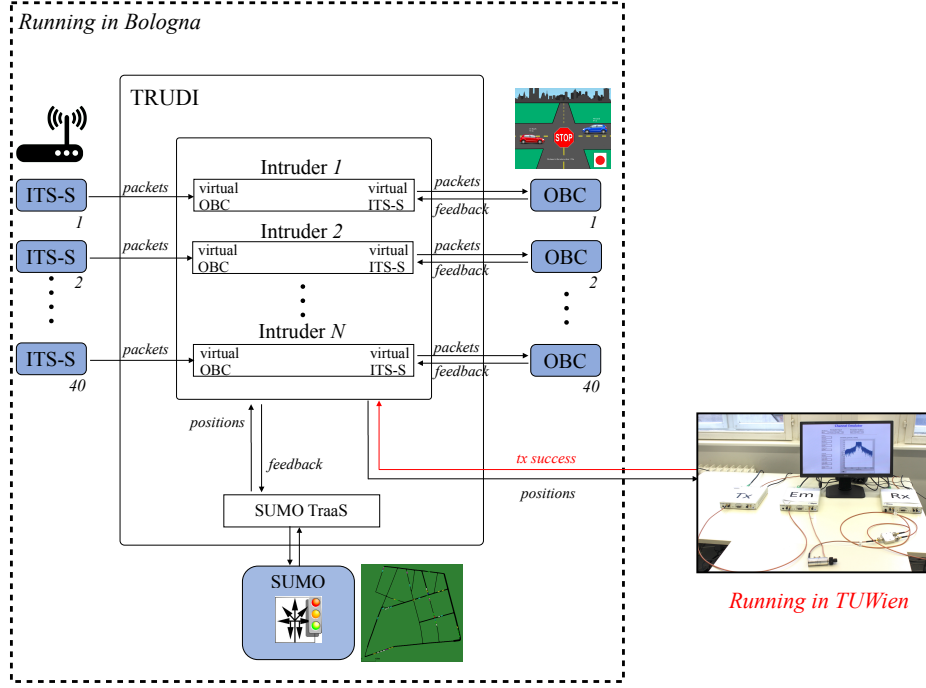


Fig. 1. Structure of the HIL platform.

generations and channel emulation, running in Vienna. A block scheme of the platform is shown in Fig. 1. All simulations run in real time, with a one-to-one correspondence between simulated and simulation time.

#### A. TRUDI

The TRUDI platform, detailed in [9], is based on the so-called intruders, which act between the wireless devices (or intelligent transport system stations (ITS-Ss)) and the corresponding controllers running inside the cars (or on-board computers (OBCs)). Each intruder mimics the OBC for the ITS-S and the ITS-S for the OBC, thus receiving and passing all exchanged messages, with the possibility to alter the content and simulate some events. In particular, the intruders modify the GPS coordinates received from the ITS-S with those obtained from the traffic simulator SUMO in order to reproduce the mobility on the road. In addition, it discards some of the messages to reproduce the transmission errors due to channel impairments.

At the same time, TRUDI receives from the OBCs a feedback indicating warnings or alarms from the ICRW application, which are then used to modify the drivers' behavior in the traffic simulator.

#### B. SUMO and the behavior of drivers

SUMO [8] is an open source microscopic and continuous traffic simulator. Among the several features of SUMO, it is also possible to modify the behavior of the drivers, for example making them more aggressive. In order to investigate the impact of the ICRW application, in this work we have exploited a feature of SUMO that allows to set the drivers to either respect or not the right of way at intersections.

First of all, we consider the following benchmark.

- *Careful case*: all drivers are always careful and respect the correct rights; this case corresponds to the basic operation of SUMO.

Figures will not explicitly show results regarding this case. In fact, looking at safety it implies no collisions by design and, focusing on traffic efficiency, the adopted metric is obtained as an improvement compared to this case.

As a further reference, we also evaluate the following case.

- *No-App case*: all drivers are always distracted (i.e., they do not respect the right of way).

All other cases imply the exploitation of wireless communications and the implemented application, as hereafter detailed.

- *ICRW cases*: all drivers are normally distracted, but become careful when alerted by the application; more specifically, if the ICRW warning is activated, then the driver becomes careful with i.i.d. probability 0.5; if the ICRW alarm is triggered, then the driver becomes careful with probability 1 (i.e., they always become careful); the driver is again distracted once the vehicle crosses the intersection.

Please note that, for the sake of readability, the acronym ICRW is left implicit in the figures of Section IV and all results except for the *No-App* belong to these cases.

#### C. Channel emulation

The testbed for emulation consists of two Software Defined Radio (SDR) platforms, namely, two NI USRP-2953R modules each equipped with 40 MHz of operation and two RF channels. One USRP is running the NI 802.11 project code which was modified to support 802.11p stack. The SDR

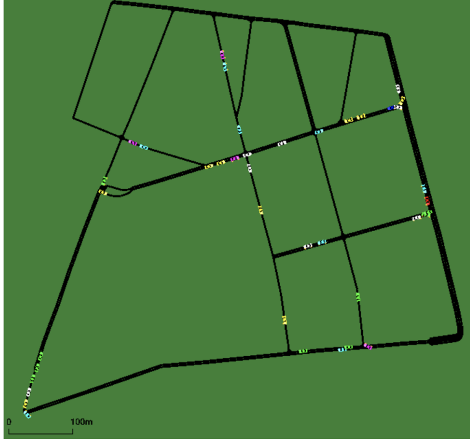


Fig. 2. Example snapshot of the scenario simulated in SUMO.

TABLE II  
MAIN SETTINGS

<b>Scenario</b>	
Simulated time	10 hours
Number of vehicles	40
Maximum speed of vehicles	50 km/h
<b>Algorithm</b>	
Warning time threshold $\Delta T_w$	$2 \cdot \Delta T_A$
Alarm time threshold $\Delta T_A$	Variable
Deceleration (for the time to break $TB$ )	$4 \text{ m/s}^2$
Reaction time $RT$	1 s

is set up in RF loop-back configuration, with channel 0 acting as transmitter, and channel 1 acting as the receiver. The other USRP module programmed as channel emulator is placed between the transmitter and the receiver. The SDR implements the time-variant channel emulator described in [12] and replicates the channel described in Tab. I.

At each periodic generation of the CAMs, a vector with the position of all the vehicles in the scenario is sent from TRUDI to the channel emulator. Based on this information, the first device logs transmission successes and failures at the receiving side, and records these events. A matrix with a map of correctly received and lost messages is returned to TRUDI. Currently, a limited number of vehicles is considered, thus interference and collisions are assumed negligible.

#### IV. RESULTS

Results obtained in the scenario are exemplified in Fig. 2. It corresponds to a portion of the city of Bologna derived from OpenStreetMap ([13]) in the premises of the Engineering School of the University of Bologna. Each simulation consists of 10 hours with 40 vehicles moving with random directions and a maximum speed of 50 km/h. The main settings are also summarized in Table II. Two groups of results, assuming either ideal or realistic channel conditions, are shown in Figs. 3 and 4, respectively. The two metrics detailed in Section II-C are shown varying the alarm threshold  $\Delta T_A$ . The warning threshold is always set to  $2 \cdot \Delta T_A$  and left implicit in the following.

Fig. 3 compares the No-App case (see Section III-B) with the ICRW cases, assuming ideal channels. Specifically, the following channels are considered:

- 1)  $PER = P_X$ : all packets are lost with i.i.d. probability  $P_X$ , independently to the position of the vehicles;
- 2)  $d_{max} = d_X m$ : all packets exchanged between vehicles whose distance is less than  $d_X$  m are correctly received, otherwise they are lost.

It can be noted from Fig. 3(a) that a lower number of collisions is always granted by the application. The reduction is more or less halved if the coverage is limited to 20 m ( $d_{max} = 20$  m) and drastically reduced in all the other cases. It can also be observed that a value of  $\Delta T_A = 0.5$  s is insufficient to avoid all the collisions, neither with an ideal channel, whereas a value of  $\Delta T_A = 1$  s allows to have no accidents when the error rate is kept at 50 % or the range sufficiently large ( $d_{max} = 60$  m).

Looking at Fig. 3(b), a positive impact on the travel time can also be noted, except for the No-App case. This means that the vehicles reduce their speed only when strictly needed, improving the traffic efficiency. As expected, the time improvement reduces with an increase of  $\Delta T_A$ , making clear the trade-off between traffic safety and efficiency. It is worth noting that the shown improvement, which might appear small, is obtained considering the entire route of the vehicles, even if the application is effective only near the intersections.

Fig. 4 shows the same outputs when the realistic channels detailed in Section II-B are used. Again, a drastic reduction of accidents (Fig. 4(a)) and an improvement of traffic efficiency (Fig. 4(b)) can be observed, with a trade-off between them that depends on the chosen value of  $\Delta T_A$ .

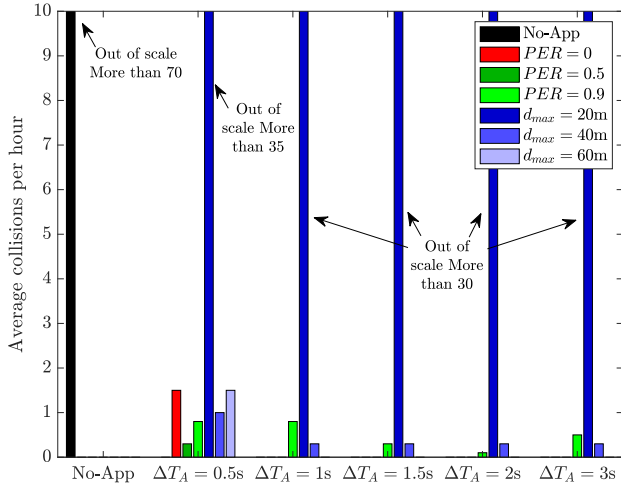
One important aspect to remark comparing Figs. 3 and 4 is that with realistic channel conditions the number of collisions occurred in a simulation never goes to zero, neither fixing  $\Delta T_A = 3$  s and basically there is no advantage in terms of traffic efficiency. This is due to the fact that in a real scenario errors tend to be strongly correlated, and bursts of errors occur, causing the presence of periods of unawareness even when the average error rate is limited.

#### V. CONCLUSION

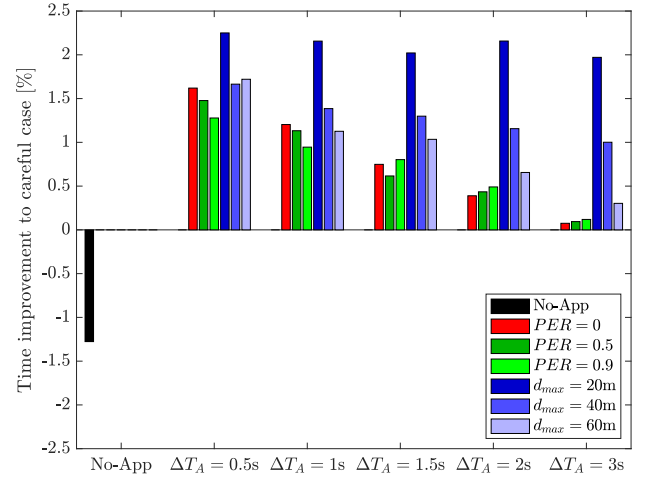
In this work, we have considered an ICRW application used in an urban scenario to improve safety and traffic efficiency, with the aim to investigate the impact of a realistic channel. The objective has been achieved exploiting a HIL platform where real ITS-G5 signals are exchanged through a channel emulator configured with realistic channels. Results have indeed demonstrated a certain trade-off between traffic safety and efficiency. In addition, the impact of realistic channels causes residual accidents in all situations, which were not observed for ideal channel conditions.

#### ACKNOWLEDGMENT

This work has been partially conducted within the DARVIS project funded by the Austrian Aeronautics Research and Technology Program TAKEOFF under grant agreement No 867400.

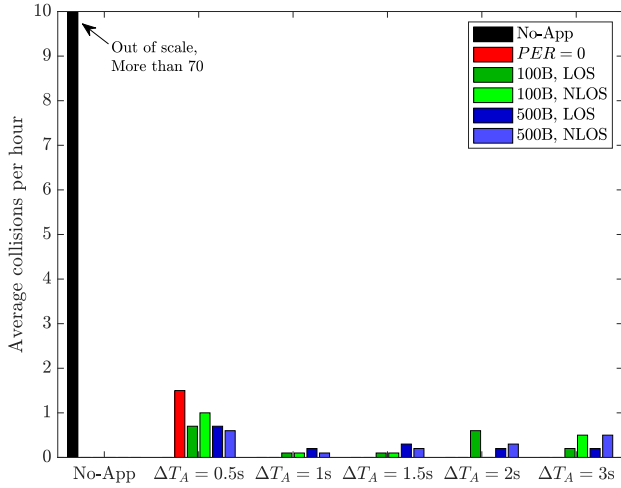


(a) Average collisions per hour.

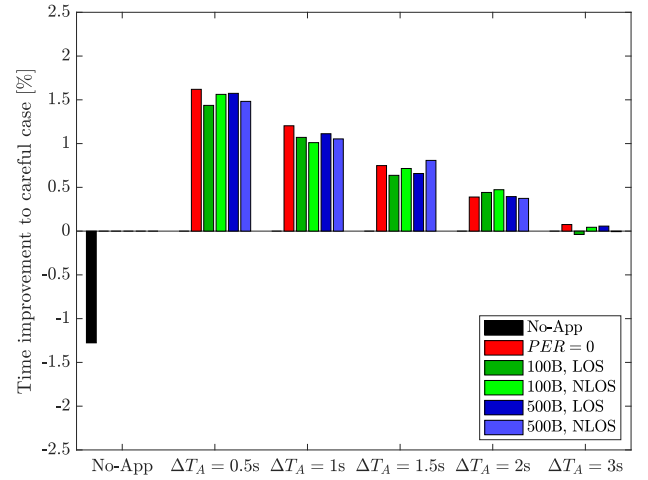


(b) Time difference compared to the case where drivers are careful.

Fig. 3. Results with reference channels. The No-App case is compared to: 1) packet losses with fixed probability, independent to the distance ( $PER = P_X$ , where  $P_X$  is the packet error rate); 2) threshold source-destination distance ( $d_{max} = d_X$ ), below which packets are correct and above which are lost.



(a) Average collisions per hour.



(b) Time difference compared to the case where drivers are careful.

Fig. 4. Results with emulated channels. The No-App case is compared to the ICRW cases with ideal channel (no packet losses,  $PER = 0$ ) and the four emulated channels: 100 byte packets, LOS and NLOS conditions, and 500 byte packets, LOS and NLOS conditions.

## REFERENCES

- [1] A. Bazzi, G. Cecchini, M. Menarini, B. M. Masini, and A. Zanella, "Survey and perspectives of vehicular Wi-Fi versus sidelink cellular-V2X in the 5G era," *Future Internet*, vol. 11, no. 6, p. 122, 2019.
- [2] "Intelligent transport systems (ITS); V2X applications; part 2: Intersection collision risk warning (ICRW) application requirements specification," *ETSI TS 101.539-2 V1.1.1*, 2018.
- [3] "Annual accident report 2018," European Commission, Tech. Rep., 2018.
- [4] "DOT HS 811 366 crash factors in intersection-related crashes: An on-scene perspective," NHTSA, Tech. Rep., 2010.
- [5] E. G. Ström, "On medium access and physical layer standards for cooperative intelligent transport systems in europe," *Proceedings of the IEEE*, vol. 99, no. 7, pp. 1183–1188, July 2011.
- [6] C. Sommer, R. German, and F. Dressler, "Bidirectionally coupled network and road traffic simulation for improved IVC analysis," *IEEE Transactions on Mobile Computing*, vol. 10, no. 1, pp. 3–15, 2011.
- [7] V. Kumar, L. Lin, D. Krajewicz, F. Hrzi, O. Martinez, J. Gozalvez, and R. Bauza, "iTETRIS: adaptation of its technologies for large scale integrated simulation," in *2010 IEEE 71st Vehicular Technology Conference*, 2010, pp. 1–5.
- [8] D. Krajewicz, J. Erdmann, M. Behrisch, and L. Bieker, "Recent development and applications of SUMO - Simulation of Urban Mobility," *International Journal On Advances in Systems and Measurements*, vol. 5, no. 3&4, pp. 128–138, December 2012.
- [9] M. Menarini, P. Marrancone, G. Cecchini, A. Bazzi, B. M. Masini, and A. Zanella, "TRUDI: Testing environment for vehicular applications running with devices in the loop," in *IEEE ICCVE*, 2019.
- [10] A. Bazzi, B. M. Masini, A. Zanella, and I. Thibault, "On the performance of IEEE 802.11p and LTE-V2V for the cooperative awareness of connected vehicles," *IEEE Transactions on Vehicular Technology*, vol. PP, no. 99, pp. 1–1, 2017.
- [11] T. Blazek, M. Ashury, C. F. Mecklenbräuker, D. Smely, and G. Ghiaasi, "Vehicular channel models: A system level performance analysis of tapped delay line models," in *2017 15th International Conference on ITS Telecommunications (ITST)*. IEEE, 2017, pp. 1–8.
- [12] G. Ghiaasi, T. Blazek, M. Ashury, R. R. Santos, and C. Mecklenbräuker, "Real-time emulation of nonstationary channels in safety-relevant vehicular scenarios," *Wireless Communications and Mobile Computing*, vol. 2018, no. 2423837, pp. 1–11, 2018.
- [13] "OpenStreetMap." [Online]. Available: <https://www.openstreetmap.org>